



BECOME A MEMBER: cityparksalliance.org/join

September 21, 2023 | 1:30-3:00 pm ET

LA COUNTY'S PARK NEEDS ASSESSMENT: A CASE STUDY ON PARK EQUITY COLLABORATION

MODERATOR



Grace Cotangco Program Manager Prevention Institute grace@preventioninstitute.org



Norma García-González Director Los Angeles County Dept. of Parks and Recreation negarcia@parks.lacounty.gov

Francisco Romero

Program Manager Prevention Institute Formerly with Promesa Boyle Heights francisco@preventioninstitute.org



Manuel Carrillo Jr. Director Recreation and Community Services City of Baldwin Park, CA MCarrillo@baldwinpark.com

ACCREDITATION AVAILABLE FOR:



Landscape Architecture Continuing Education System[™] *NEW!* General CEUs



ADVANCING PARK EQUITY: PARK NEEDS ASSESSMENT

NORMA E. GARCÍA-GONZÁLEZ, DIRECTOR COUNTY OF LOS ANGELES DEPARTMENT OF PARKS AND RECREATION

CITY PARKS ALLIANCE WEBINAR SEPTEMBER 2023



COUNTY OF LOS ANGELES PARK SYSTEM









5 DPR HQ Offices

PARKS





PARK AMENITIES Lakes (3 Boating And Recreation/Swimming Lakes) **475** Sports Amenities **36** Swimming Pools **Boxing Arena 23** Splash Pads ~ 13 **Skate Parks 60 Community Centers**

FAILED MEASURE IN 2014: PROPOSITION P

Los Angeles Times

OPINION

Endorsement: No on Proposition P

BY THE TIMES EDITORIAL BOARD

OCT. 12, 2014 5 AM PT

In August, at close to the last possible minute to do so and with little notice to the public, the Los Angeles County Board of Supervisors added a measure to the Nov. 4 ballot that would impose an annual \$23 parcel tax to pay for parks and other facilities. Proposition P - think P for parks - is offered as an extension of a tax that property owners have been paying annually since voters approved it in 1992 but that expires next June.

And what could be bad about continuing to raise money for parks? For more than parks, in fact? Proponents note that the 1992 ballot measure — Proposition A — has been used to acquire and preserve open space, develop trails, build recreation facilities, refurbish restrooms and create youth centers, senior centers, nature centers. Its funds were used to make improvements to the Hollywood Bowl and other cultural landmarks. It paid for projects that employed thousands of young people.

Prop P fails to get the 2/3 votes needed to pass

COUNTY MEASURE P		Votes	Percent
<pre>P - PARCEL SPECIAL TAX LEVY (2/3 OF VOTES CAST)</pre>	- YES - NO	862,224 508,672	62.89 37.11
TOTAL PRECINCTS 5,027 REGISTRATION 4,892,047	PRECINCTS REPORTING*	5,027	100

LA COUNTY BOARD OF SUPERVISORS APPROVED COUNTYWIDE PARKS NEEDS ASSESSMENT IN 2015

Los Angeles Times

CALIFORNIA

After tax defeat, L.A. County approves new study of recreation needs

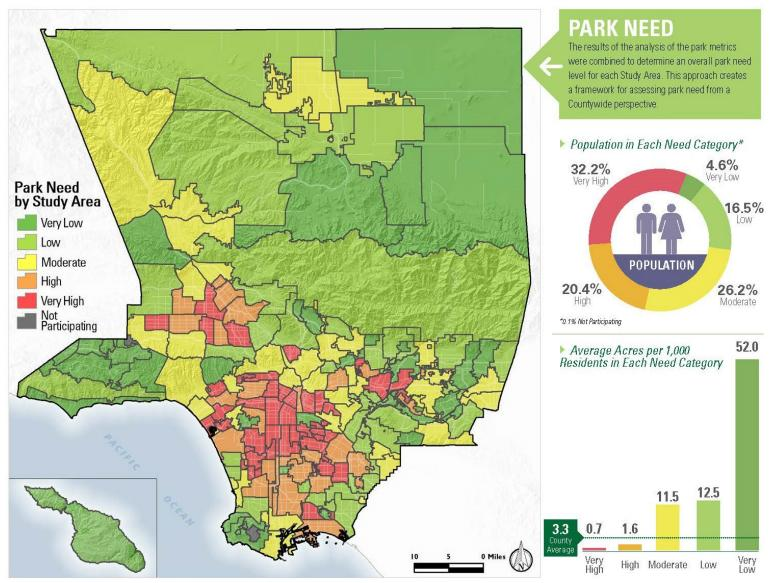


Three months after Los Angeles County voters narrowly defeated a parcel tax for parks, the county Board of Supervisors on Tuesday unanimously authorized a \$3.5-million survey of recreation facilities and needs throughout the county.

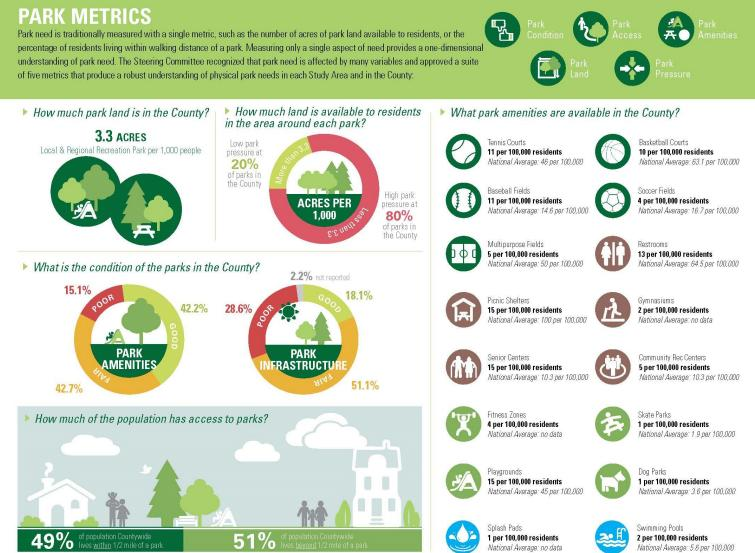
Officials said the Comprehensive Parks and Recreation Needs Assessment is necessary before they consider putting another parks tax measure on the ballot, perhaps as soon as next year.

The assessment, to be developed with help from residents of the 88 cities in the county and its unincorporated communities, also is meant to guide officials as they decide how to spend the approximately \$140 million remaining from earlier parks tax measures.

2016 PARKS NEEDS ASSESSMENT: OUR NORTH STAR



PNA USES METRICS TO DETERMINE PARK NEED



COMMUNITY ENGAGEMENT AND OUTREACH



Figure 23. Fact Sheet, Spanish and Chinese



ICREE EL FUTURO DE SUS PARQUES!

¿Su familia juega al básquet o al fútbol? ¿Les gusta nadar? ¿Alguno juega tenis? ¿O simplemente quieren hacer una caminata? Los parques son fundamentales para que las comunidades se mantengan saludables y florecientes. Hemos hecho un balance de lo que tenemos: parques, installaciones recreativas y espacios abiertos existentes, y el estado en que se encuentran. Ahora necesitamos saber lo que usted quiere. · ¿Donde es mayor la necesidad de nueros parques, instalaciones recreativas o espacios abiertos? · ¿Cuáles parques es necesario reparar o amplian? · ¿Qué tipo de recreación se necesita más? ¿Qué hará que su familia y su vecindario estén al aire libre, sanos, felices y haciendo ejercicio? Asista a nuestro taller. Juntos crearemos una lista de prioridades de parques para nuestra comunidad.


創造公園的美好未來!

您的家人打敲球或踢足球嗎? 喜歡游泳嗎?有人喜歡打絕咪嗎? 或者只想散散步?公圆對於建造健康繁 葵的社區十分重要。 我們清點了目前我們所擁有的--現 有的公園、休閒娛樂設施和開放空 間——以及他們的現狀。現在·我們需 要知道您的想法。 我們在哪裡最需要新的公園、休閒獎 樂設施或開放空間? 公園需要修整或描建? 最需要哪種休閒娛樂設施? 什麼能讓您的家人和鄰居保 持健康愉快並 且出門去健身 運動呢?請參加 我們的研討會。我們將會一起列 出我們社區公園建設的首要工

法切線会構設合会影响









1.1 million+

Social Media

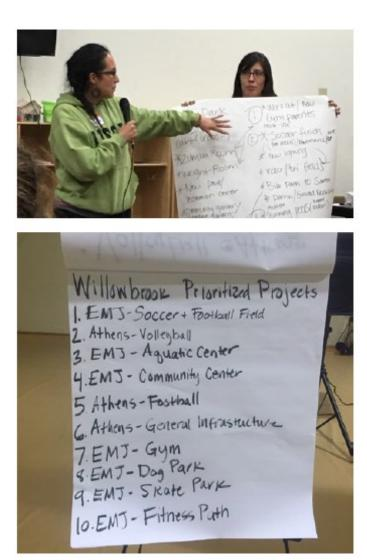






Workshop in Unincorporated Charter Oaks

COMMUNITY ENGAGEMENT AND OUTREACH






Figure 62. Most Frequently Prioritized Park Projects, by Project Type



2016 PARK NEEDS ASSESSMENT (PNA) RELATIONSHIP TO MEASURE A

- Findings informed need for a park measure – Measure A
- Allocation of Measure A funds tied to Park Equity – Parks Needs Assessment results
- Measure A ensures periodic updates of Parks Needs Assessment



enartment of Parks & Recrea

PROPOSITION P (2014) VS. MEASURE A (2016)

Prop P failed to get the 2/3 votes needed to pass

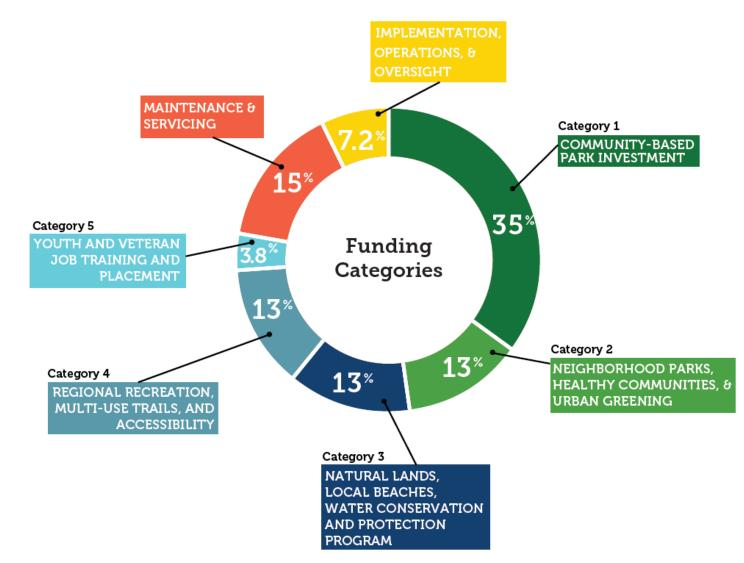
Measure A approved by almost 75% of voters

COUNTY MEASURE P		Votes	Percent	COUNTY MEASURE A	Votes	Perc
		862,224 508,672	62.89 37.11	A - SPECIAL PARCEL TAX LEVY (2/3 OF VOTES CAST)	- YES 2,363,405 - NO 791,939	74. 25.
TOTAL PRECINCTS 5,027 REGISTRATION 4,892,047	PRECINCTS REPORTING*	5,027	100	TOTAL PRECINCTS 4,988 REGISTRATION** 5,103,353	PRECINCTS REPORTING* 4,988	1

Other Recent Measures in L.A. County:

- **Measure M** (Transportation): 71%
- **Measure H** (Housing/Homelessness): 69%
- **Measure W** (Stormwater/Water Quality): 69%

MEASURE A FUNDING



- Funded by a local parcel tax on all properties within Los Angeles County
- Exceptions: Publicly owned parcels and non-profits (churches, schools, etc.)
- 1.7 cents/square foot of improvements on the parcel, subject to bi-annual adjustment based on the consumer price index

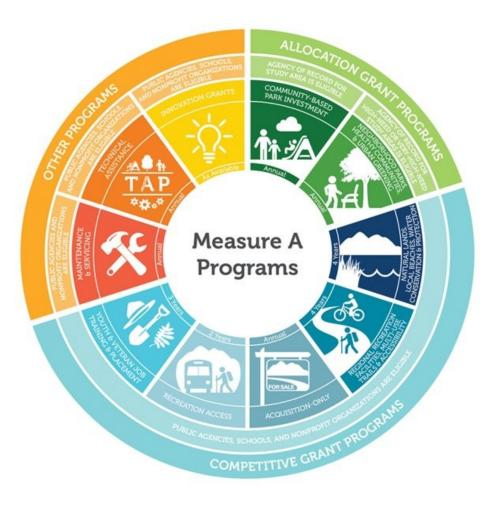
HOW DOES MEASURE A ADDRESS PARK INEQUITY?

Three ways:

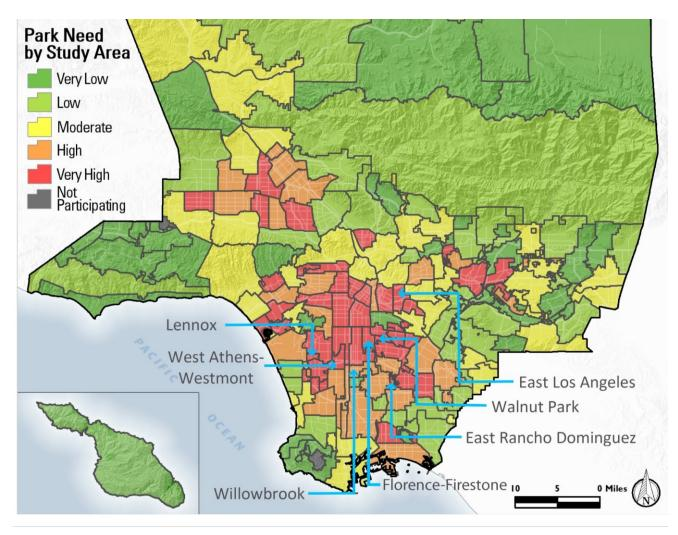
1) 30% dedicated to Cities and Unincorporated Areas with high/very high park need

2) A minimum of 30% of all competitive grant funds shall be awarded to projects in/serving high/very high park need communities

3) A Technical Assistance Program (TAP) that includes exclusive professional consulting services to support the planning, community engagement & development of projects in park high/very high need communities



IMPLEMENTATION: NEW PARKS IN HIGH PARK NEED AREAS

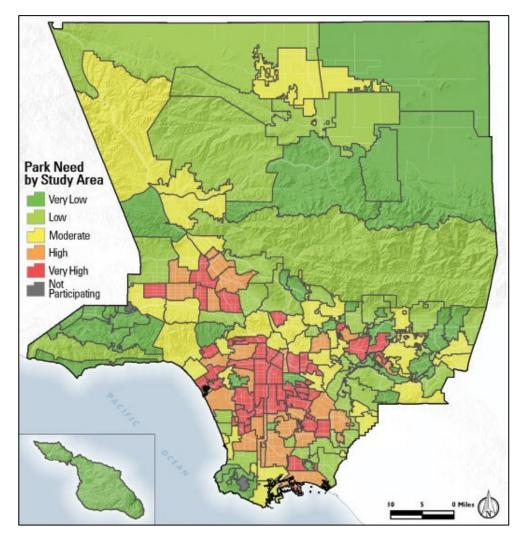


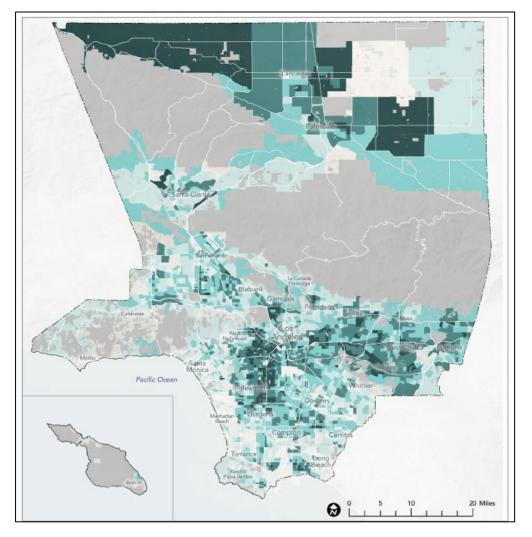
- Woodcrest Play Park (West Athens-Westmont)
- Earvin "Magic" Johnson Recreation Area (Willowbrook)
- Walnut Park Pocket Park (Walnut Park)
- 92nd Street Linear Park (Florence-Firestone)
- 95th and Normandie Pocket Park (West Athens-Westmont)
- Puente Hills Regional Park (San Gabriel Valley)
- Parks on the Move (Lennox, West Athens-Westmont, Bassett)

2022 PNA+ BUILDS ON THE 2016 PNA

2016 Park Need Level

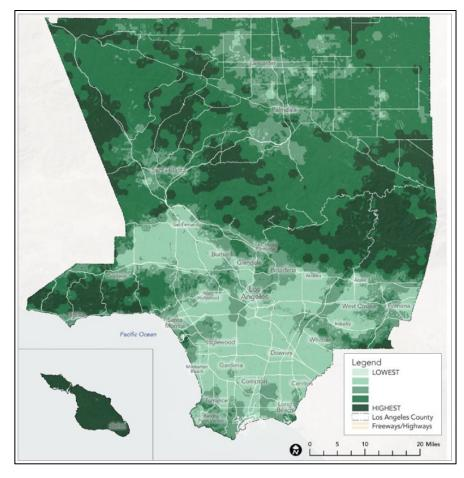
2022 Population Vulnerability





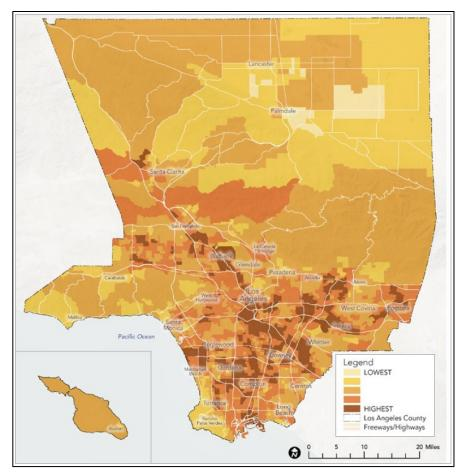
CONSERVE AND RESTORE LANDS

Environmental Benefits



Indicators: Species Diversity, Significant Habitat, Habitat Connectivity, Proximity to Waterbody, Habitat Type

Environmental Burdens

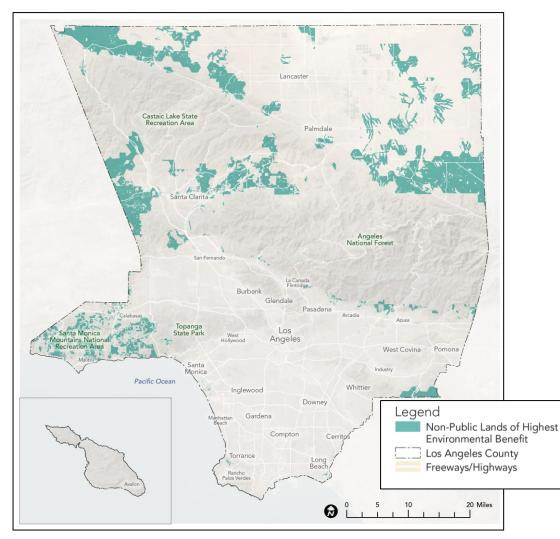


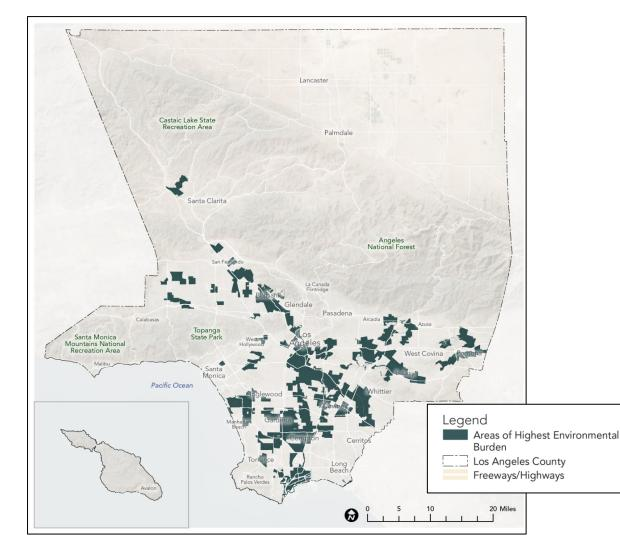
Indicators: Groundwater Threat, Hazardous Waste, Drinking Water Quality, Fine Particulate Matter, Pollution Burden

PRIORITIZE AREAS FOR CONSERVATION AND RESTORATION

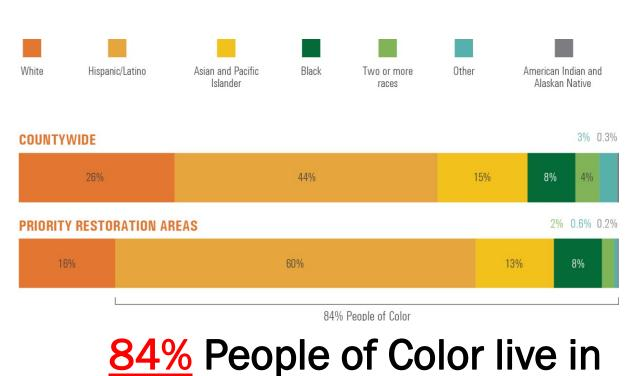
Conservation

Restoration



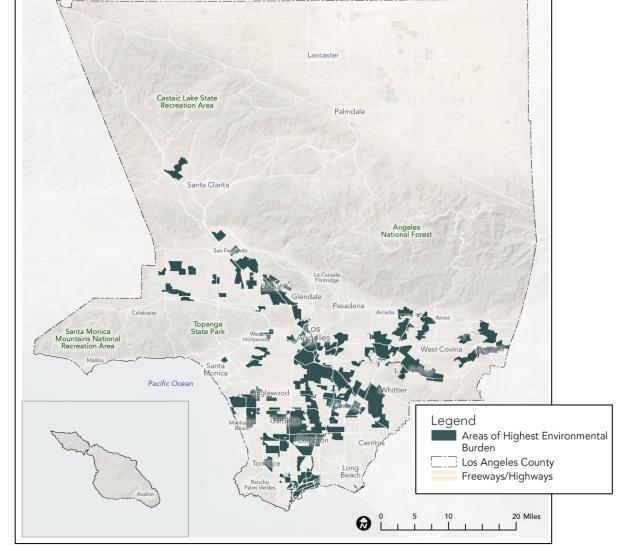


RESTORE LANDS FOR ENVIRONMENTAL JUSTICE



areas with the highest

environmental burden



BOARD ADOPTED THE PNA+ IN DECEMBER 2022



WHAT'S NEXT?

DPR was able to secure over \$2M for the implementation of the PNA+.

PNA+ Coalition, comprised of community-based organizations and conservancies, will drive the framework for PNA+ implementation.

The PNA+ will include conducting parcel-level analysis, developing a land acquisition toolkit and modeling the biodiversity, habitat, climate resilience and public health benefits of restoration of degraded lands.

TAKE AWAY(S)...

1. Coalition: Invest in Building a Coalition

2. Leadership: Nurture Your Champion

3. Data: Invest and Center Decision-Making on "Data"

For more information about the PNA and PNA+, please visit: https://lacountyparkneeds.org/



People Power Towards Park Equity:

Measure A and

Park Needs Assessment +







UNITED FOR PARK EQUITY

Movement Building, Community Investments, and Systems Change March 2023



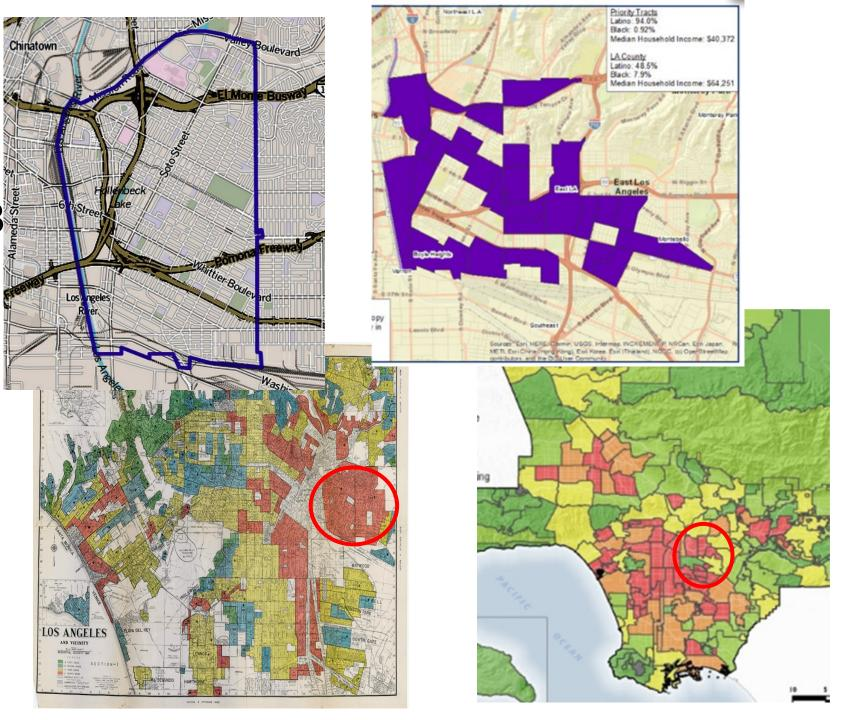
tinyurl.com/parkequity23

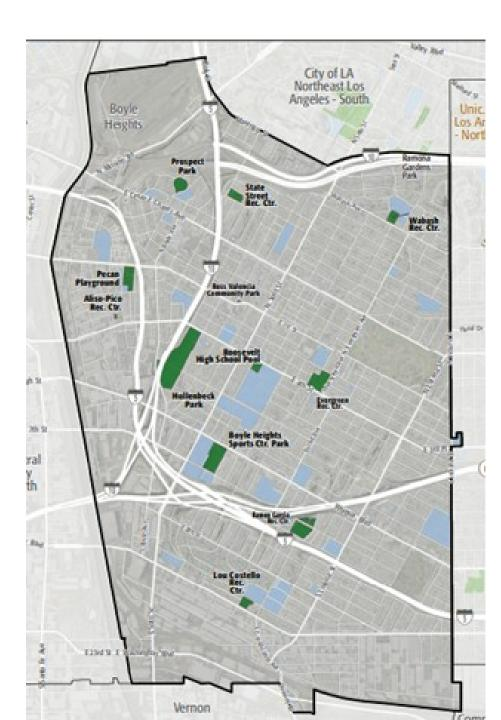






- Redlining
- Racial Covenants
- 95% Latino
- Median Income \$28 30K
- 5, 10, 60, 710 Freeways
- CalEnviro: 5th Percentile "Toxic Hotspot"



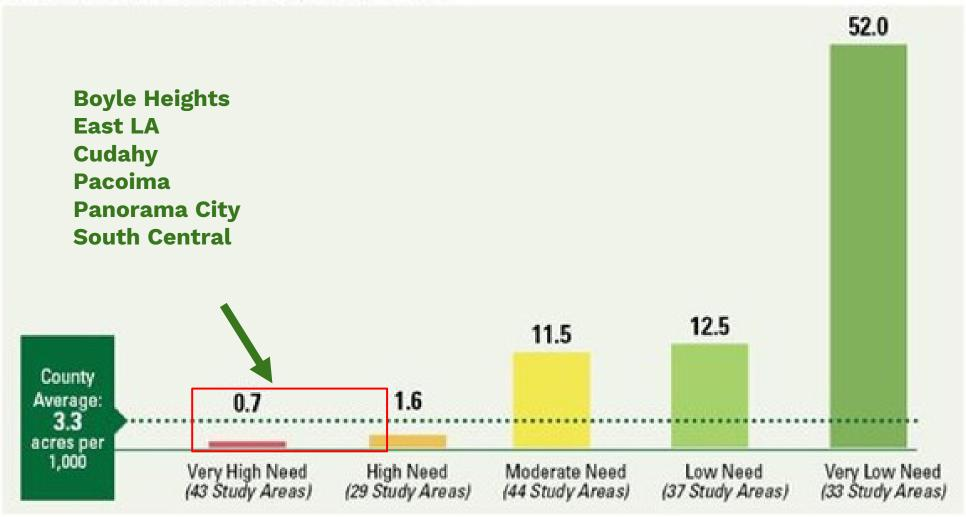


BOYLE HEIGHTS (Area 135)

- 12 Parks (+2 new parks in development)
- 53.8 Acres of Parks
- 85,937 Population
- 0.6 Average Acres per 1,000 People
- 75% of population lives ½ mile from a park



Average Acres Per 1,000 in Each Park Need Category





MOBILIZING FOR MEASURE A: A broad alliance is formed to mobilize, collect signatures, and boost support for Measure A (Workshops, events, actions and more)





MEASURE A: (Link)


- Funds for Parks, Open Spaces, Beaches and more
- November 8, 2016 was on the ballot
- It is a "one and a half penny" tax per square foot of "structural" parcels of property.
- APPROVED! Majority vote required (66.67%)
- (RESULTS)

Measure A					
Result	Votes	Percentage			
🛩 Yes	2,363,405	74.9 %			
No	791,939	25.1%			









STEERING COMMITTEE MEASURE A IMPLEMENTATION AND FORMATION OF PARK EQUITY ALLIANCE

- Three dozen reps from cities, county, key stakeholders 2017-2018
- Meetings held in English only, in the morning
- Community engagement and equity provisions were debated
- Grassroots CBOs began to attend and eventually saw need to form the PEA
- Community voice: Began to intervene, bring residents, provide interpretation, transportation, public comments.
- Letter writing and board visit campaign to press for equity provisions
- Mobilized 300 residents to key board meeting where grants admin manual would be adopted.
- Oversight seats











- (ORGANIZING SUCCESSFUL CAMPAIGNS)
- (POWER ANALYSIS)
- (PARKS AND FAMILY HEALTH)
- (RPOSD MEASURE A REPORTS AND UPDATES)
- (ENGAGING ELECTED OFFICIALS AND REPS)
- (PROGRAM DEVELOPMENT)
- (ASSET MAPPING)
- · (LAND USE)
- (NAVIGATING PARK SYSTEMS)

PARK EQUITY CAPACITY-BUILDING THEMES

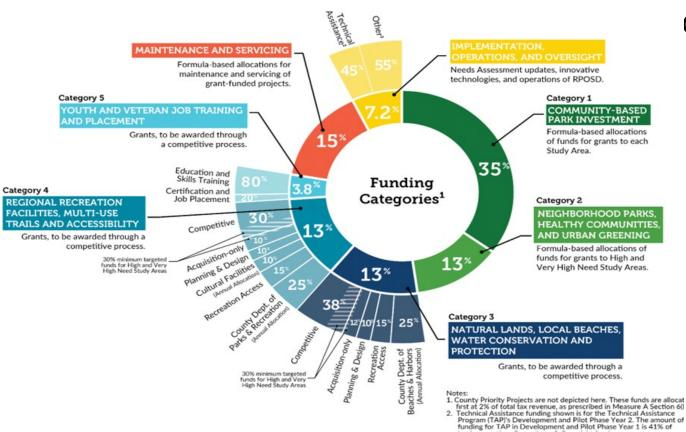
Invest in community power-building:

CBOs, Community and Networks

MEASURE A -EQUITY PROVISIONS 2019



- 30% competitive prioritized grants for projects in high-need areas
- The technical assistance program to support high-need communities
- A prevention policy to minimize displacement
- Strong participation and involvement of the community: scoring criteria



ONGOING ADVOCACY AND OVERSIGHT

- Monitor county board meetings on budgets
- Measure A RPOSD Community Oversight Advisory Board
- Continue to build power of alliances and community base
- Capacity-building, trainings and tech assistance around key issues
- Leveraging of resources and funds from philanthropy and county/government
- Join the County Parks Needs
 Assessment Coalition



THE SPECTRUM OF COMMUNITY ENGAGEMENT TO OWNERSHIP

Rosa Gonzalez

Power Power

2

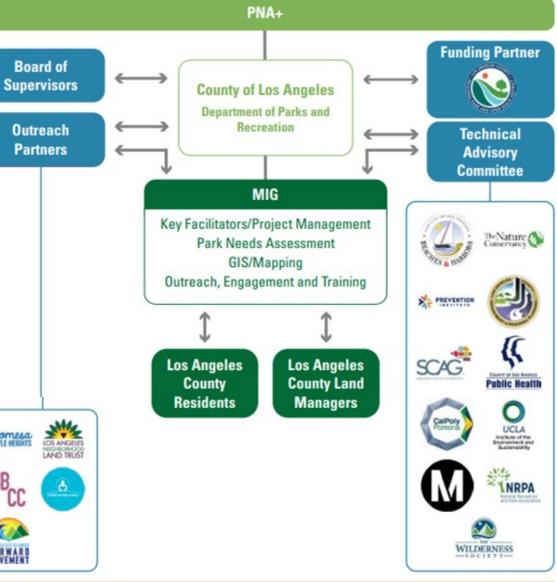
STANCE TOWARDS COMMUNITY	IGNORE	INFORM	CONSULT	INVOLVE	COLLABORATE	DEFER TO
	Marginalization	Placation Provide the	Tokenization	Voice	Delegated Power Ensure community	Community Ownership
ENGAGEMENT GOALS	decision-making processes	community with relevant information	the community	needs and assets are integrated into process & inform planning	capacity to play a leadership role in implementation of decisions	participation and equity through community- driven decision- making; Bridge divide between community & governance
MESSAGE TO COMMUNITY	Your voice, needs & interests do not matter	We will keep you informed	We care what you think	You are making us think, (and therefore act) differently about the issue	Your leadership and expertise are critical to how we address the issue	It's time to unlock collective power and capacity for transformative solutions
ACTIVITIES	Closed door meeting Misinformation Systematic	Fact sheets Open Houses Presentations Billboards Videos	Public Comment Focus Groups Community Forums Surveys	Community organizing & advocacy House meetings Interactive workshops Polling Community forums	MOU's with Community-based organizations Community organizing Citizen advisory committees Open Planning Forums with Citizen Polling	Community-driven planning Consensus building Participatory action research Participatory budgeting Cooperatives
RESOURCE ALLOCATION RATIOS	100% Systems Admin	70-90% Systems Admin 10-30% Promotions and Publicity	60-80% Systems Admin 20-40% Consultation Activities	50-60% Systems Admin 40-50% Community Involvement	20-50% Systems Admin 50-70% Community Partners	80-100% Community partners and community-driven processes ideally generate new value and resources that can be invested in solutions



POWER OF RELATIONSHIPS AND PARTNERSHIPS

- Early key outreach to PEA and other networks: Understanding that there are organized community groups ready to get involved and lead
- Communication and prep
- Contracts funding, resources
- Focus groups
- Consulting and revisiting findings
- Follow up, report backs





Source: PNA+ Report







KEY PARTNERSHIPS - COLLABORATION LEARNINGS:

- Connect and contract with the power CBOs for projects, community engagement (can be non-traditional orgs) - Ex. PNA+ Survey Outreach with Park Equity Alliance and other key CBOs
- Communication and Regular Meetings: Work to meet at least quarterly with parks department leaders
- Culturally appropriate outreach, list servs, multiple languages
- Partnerships long term commitment to build relations, trust over time. Consistency and periodic (ex. County parks rec dept. Community Info Series)

THANK YOU



City Parks Alliance Webinar

LA County's Park Needs Assessment: A Case Study on Park Equity Collaboration


Thursday, September 21, 2023



CITY OF BALDWIN PARK

MANUEL CARRILLO JR.

DIRECTOR OF RECREATION & COMMUNITY SERVICES

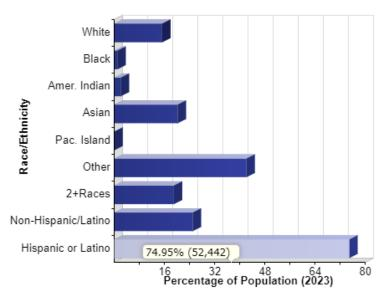


City of Baldwin Park

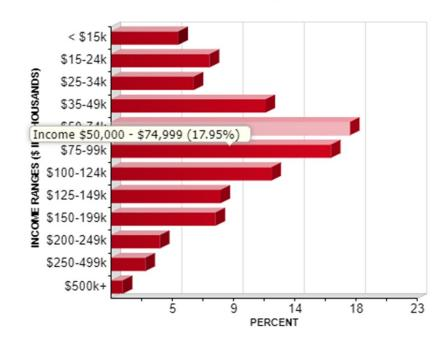
Demographics

- Hub of the San Gabriel Valley
- Population 69,972
- Square Miles 6.7
- 20 miles East of Los Angeles
- Home of the original In-N-Out

POPULATION BY RACE



HOUSEHOLDS BY INCOME




Park System

Five (5) Parks

- Barnes Park (6.57 Acres) 0.53 park acres per 1,000
- Hilda L. Solis Park (1.96 Acres) 0.15 park acres per 1,000
- Morgan Park (8.06 Acres) 0.24 acres per 1,000
- Syhre Park (1.37 Acres) 0.07 park acres per 1,000
- Walnut Creek Nature Park (4.56 Acres) 0.94 park acres per 1,000

Park Acres – 21.1




City of Baldwin Park Master Plan

- San Gabriel and Lower Los Angeles Rivers and Mountains Conservancy (RMC) -\$50,000 Grant for Park Master Plan
- 2007 Completed Park Master Plan
- Applied for various competitive grants
- Contracted with a grant consultant as needed

Secured \$2,995,561 in park grants through 2017

- \$30,000 Hilda L. Solis Park Fitness Zone Kaiser Permanente
- \$75,000 Barnes Park Splash Pad Upper San Gabriel Valley Water District
- \$13,100 Barnes Park Playground CalRecycle
- \$60,500 Barnes Park Fitness Project Land and Water Conservation Fund
- \$35,000 Walnut Creek Nature Park Master Plan RMC
- \$200,000 Walnut Creek Nature Park Phase I LA County Regional and Open Space District
- \$300,000 Barnes Pak Improvements LA County Regional and Open Space District
- \$220,000 Walnut Creek Nature Park Phase I CA Natural Resource Agency
- \$330,792 Walnut Creek Nature Park Phase II LA County Regional and Open Space District
- \$480,000 Walnut Creek Nature Park Phase II Land and Water Conservation Fund
- \$78,169 Walnut Creek Nature Park Phase III State of CA Housing Comm. Development
- \$823,000 Walnut Creek Nature Park Phase III CA Natural Resource Agency
- \$350,000 Morgan Park Improvements CA Natural Resource Agency



City of Baldwin Park Master Plan

Improve existing infrastructure

Walnut Creek Nature Park



Morgan Park Playground Improvements



Barnes Park Improvements



Los Angeles County Comprehensive Park & Recreation Needs Assessment Process

2016 Los Angeles County conducted the first ever Comprehensive Park & Recreation Needs Assessment

- The purpose of the study was to conduct a comprehensive assessment of the park and recreation needs and opportunities in Los Angeles County
- We all need Parks campaign was lead by County
 - PSA on all platforms
- Provided templates and trained staff
- Promoted engagement meeting
 - Posted notice
 - Website
 - Social Media
 - School flyer distribution
 - Facility Counters/Reception Areas



CREATE THE FUTURE OF YOUR PARKS!

Does your family play basketball or soccer? Like to swim? Tennis anyone? Or just want to take a hike? Parks are critical for healthy, thriving communities.

We've taken stock of what we have-the existing parks, recreation facilities and open space-and what kind of shape they're in. Now we need to know what *you* want.

- Where do we most need new parks, recreation facilities or open space?
- Which parks need repair or expansion?
- What type of recreation is most needed?

What will make your family and your neighborhood healthy, happy and out getting physical exercise? Come to our workshop. Together, we'll create a list of park priorities for our community.

CITY COUNCIL Manuel Lozano, Mayor Monica Garcia, Mayor Pro-Tem COUNCILMEMBERS Cruz Baca - Ricardo Pacheco - Susan Rubio Alejandra Avila, City Clerk Maria Contreras, City Treasurer



LOS ANGELES COUNTYWIDE COMPREHENSIVE PARK & RECREATION NEEDS ASSESSMENT





COME TO OUR COMMUNITY MEETINGS!

Wednesday, January 13, 2016 6:00PM

Esther Snyder Community Center 4100 Baldwin Park Boulevard Baldwin Park , CA 91706

For more information (626) 813-5247, Ext.317

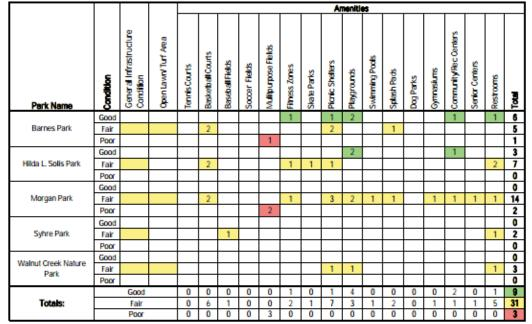
This is your chance to direct park funding for the next decade.

www.LACountyParkNeeds.org www.baldwinpark.com

Los Angeles County Comprehensive Park & Recreation Needs Assessment Process

- Provided a stipend
- Conducted amenity quantities and conditions
- Five (5) Park Metrics
 - Park Condition
 - Park Access
 - Park Amenities
 - Park Land
 - Park Pressure
- Park Metrics were combined to determine an overall park need for each Study Area

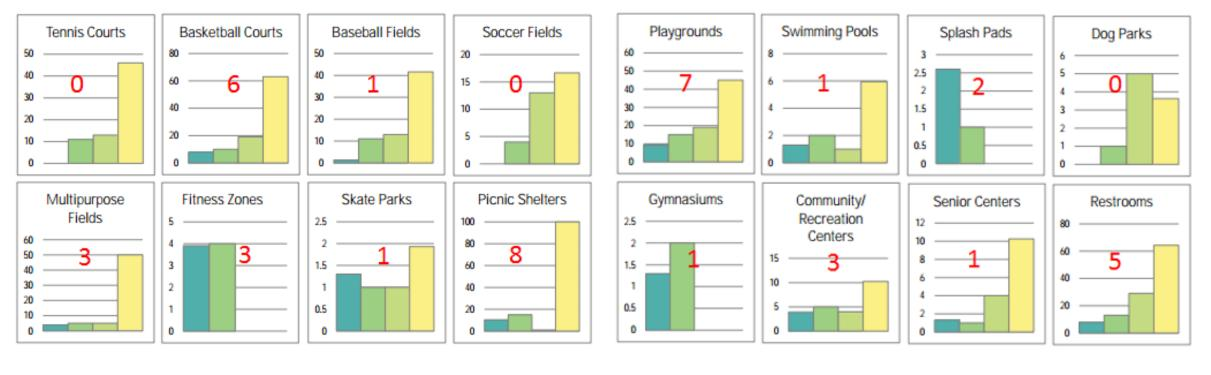
AMENITY QUANTITIES AND CONDITIONS





Park Metrics

AMENITIES PER 100,000 PEOPLE

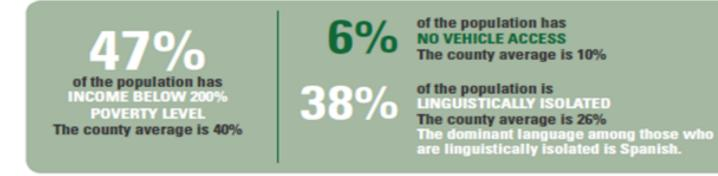


Study Area County Avg. State Top Cities Avg. Nation Top Cities Avg.

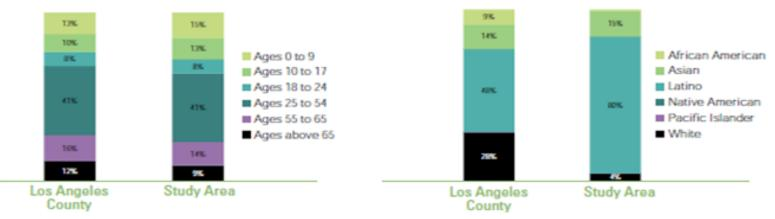
ACILITATOR TOOLKIT

City of Baldwin Park Study Area | 19

Community Profile



POPULATION DISTRIBUTION BY AGE



POPULATION DISTRIBUTION BY RACE/ETHNICITY

Results

 The results of the analysis of the park metrics were used to determine an overall park need level for each Study Area

Plan determined that the City of Baldwin Park, continues to rank as a very park poor community in all three categories with only 0.3 park acres per 1,000 compared to the County average of 3.3 per 1,000

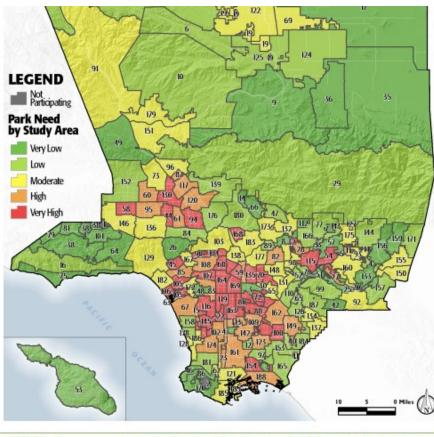
 In addition, a mere 22% of the population has accessibility to walk to a park compared to the County average of 49% being within walking distance

Park Equity

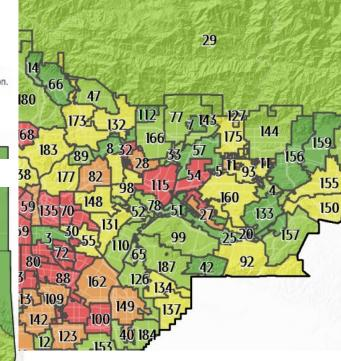
PARK NEEDS FRAMEWORK: COUNTYWIDE ASSESSMENT OF NEED

The results of the analysis of the park metrics were used to determine an overall park need level for each Study Area. Please refer to Section 3.0 Park Needs Framework of the main report for additional information.

City of Baldwin Park (#54) has a very high park need.



Los Angeles Countywide Comprehensive Park & Recreation Needs Assessment



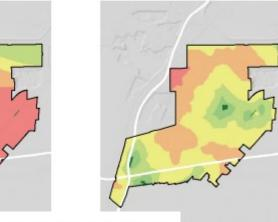
Results

WHERE ARE PARKS MOST NEEDED?

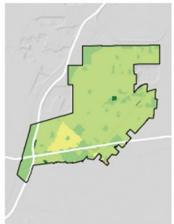
+

PARK ACRE NEED

DISTANCE TO PARKS

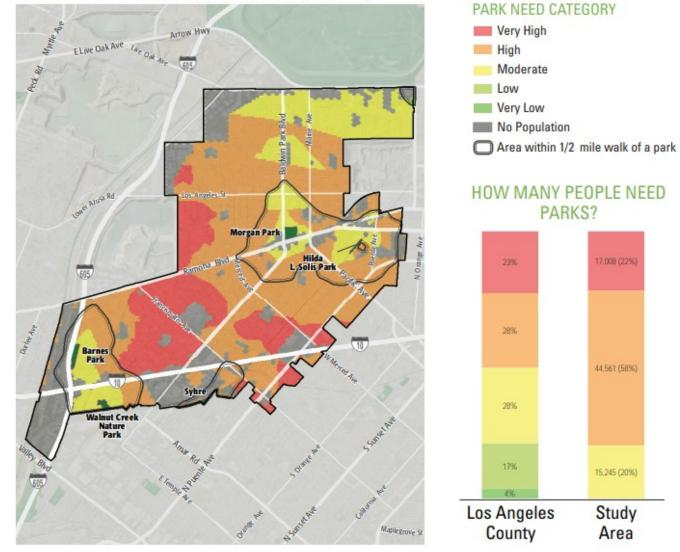


POPULATION DENSITY





*Calculated using the following weighting: (20% x Park Acre Need) + (20% x Distance to Parks) + (60% x Population Density)



Los Angeles Countywide Comprehensive Park & Recreation Needs Assessment

APPENDIX A

17,008 (22%)

44,561 (58%)

15,245 (20%)

Study

Area

Los Angeles County Comprehensive Park & Recreation Needs Assessment -Next Steps

- Secured Grant Writer
- Applied for Grants
- Partnerships
 - Baldwin Park Unified School District
 - Amigos De Los Rios
 - Active SGV
 - Nature for All
 - Kaiser Permanente
- Established potential projects list
- Land acquisition
 - Barnes Park Public Works green waste and adjacent lot (to expand)
 - NEW Park Joanbridge Street & Maine Avenue Pocket Park



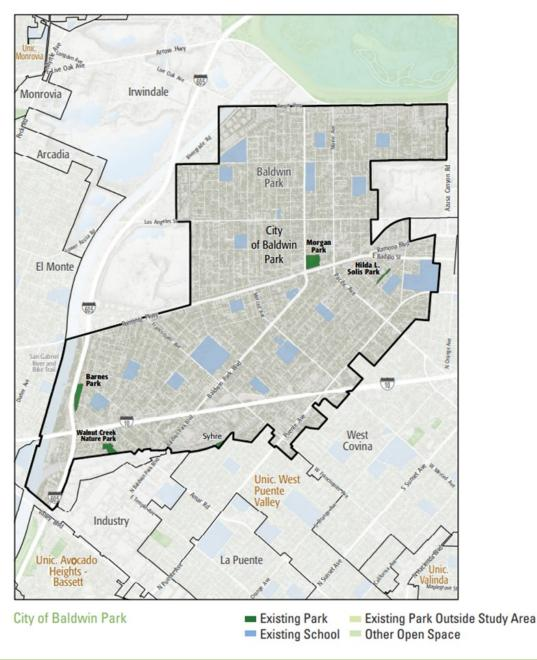


- ★ Regional Trails Trails that connect community to San Gabriel Mountains
- 🔆 Bike Racks at all parks
- 🔆 Dog Park at existing park
- Soccer Field
- 🔶 City Plaza
- 🔆 Pocket Park North
- Repair multipurpose field at Morgan Park
- ★ Repair multipurpose field at Barnes Park
- New park 605 Fwy & Baldwin Park Blvd.
- ★ ADA Accessibility at all parks
- 🔆 Repair restrooms at existing parks
- ★ Nature Based Play
- New park Ramona Blvd. & Baldwin Park Blvd.
- ★ Include water conservation native plants
- New Park Baldwin Park Blvd. & 10 Fwy
- 🔆 Repair amenities at all parks
- Tennis court at existing park
- ★ Community Garden



Los Angeles County Comprehensive Park & Recreation Needs Assessment -Next Steps

- Measure BP ¾ Cent Sales Tax Measure
- Decommission of Schools



Los Angeles County Comprehensive Park & Recreation Needs Assessment - Next Steps

\$29,243,198 in Grants (includes TAP Allocation)

- \$750,000 Expand Teri G. Muse Family Service Center Omnibus Funding Bill
- \$2,222,000 Roadside Park U.S. Department of Housing and Urban Development (HUD) Community Project Funding
- \$761,672 Joanbridge and Maine Avenue Pocket Park- San Gabriel and Lower Los Angeles Rivers and Mountains Conservancy, Climate Resiliency Program
- \$285,000 Joanbridge and Maine Avenue Pocket Park, Design/Project Management/Community Engagement LA County Regional Park & Opens Space District (TAP Allocation)
- \$224,288 Renovate Daycare into Recreational Space Prop 68 Per Capita Allocation
- \$993,700 Big Dalton Greening Project San Gabriel and Lower Los Angeles Rivers and Mountains Conservancy, Climate Resiliency Program
- \$3,090,000 Barnes Park Expansion Project Prop 68 Specified Grant (Round 4)
- \$3,285,000 Big Dalton Wash Trail & New Pocket Parks Prop 68 Statewide Park Development and Community Revitalization (Round 4)
- \$6,000,000 Susan Rubio Zocalo Park State of California 2021-22 Budget Act
- \$14,735,690 Barnes Park Multi-Benefit Stormwater Capture Project Safe Clean Water Program Grant (Measure W)
- \$342,850 Big Dalton Wash Trail Pocket Park Natural Resource Agency
- \$2,552,998 Big Dalton Wash Greenway Development Statewide Development & Community Revitalization Grant

Los Angeles County Regional Park & Opens Space District – TAP Allocation

- The Technical Assistance Program (TAP) can be used for a variety of unique services geared towards expanding parkland, including pre-acquisition services, community outreach and engagement, etc.
- Allocation to High and Very-High Park Need Cities
- Baldwin Park received \$285,000 of TAP Funds
- Joanbridge St. & Maine Avenue Pocket Park
 - Design, project management and community engagement services





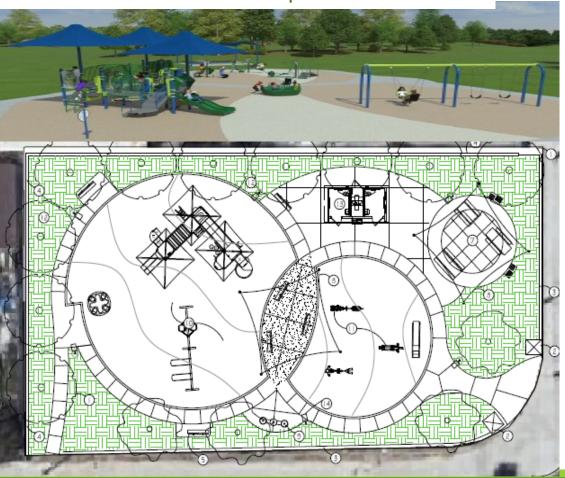
Los Angeles County Comprehensive Park & Recreation Needs Assessment – TAP Allocation

Joanbridge St. & Maine Avenue Pocket Park





Conceptual

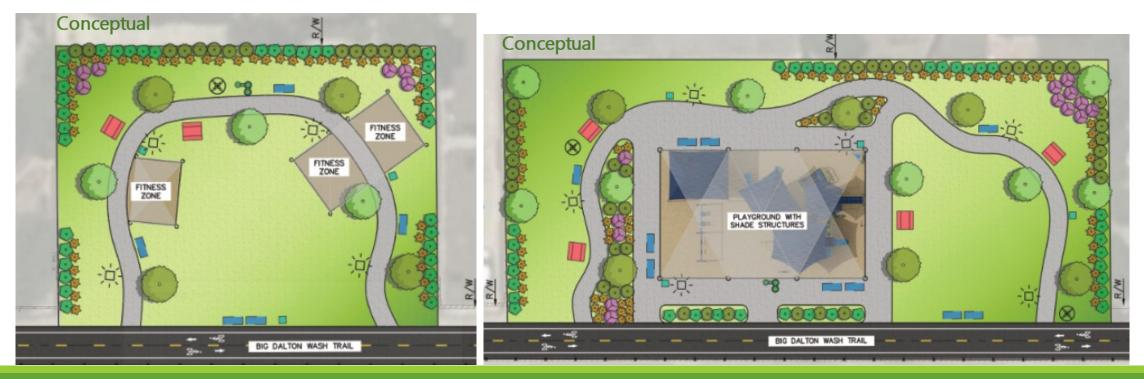


Joanbridge Street and Maine Avenue Pocket Park

Funding	Fund Amount
Los Angeles County Regional Park & Open Space District - TAP	\$285,000
San Gabriel and Lower Los Angeles Rivers and Mountains Conservancy	\$761,672
Athens Inc. Settlement (MRF)	\$100,000
	\$1,146,672



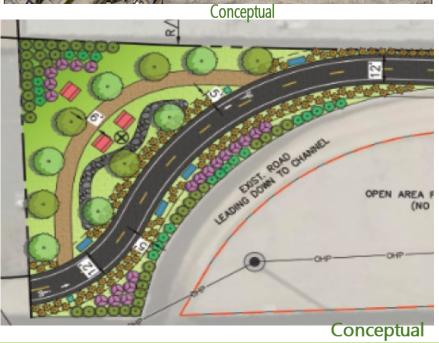














Funding	Fund Amount
City of Baldwin Park	\$1,150,000
Active Transportation Program	
CA Transportation Development Act	
LA Metropolitan Transportation Authority of 2009 Grant	
Proposition C-a half-cent sales tax measure approved by voters in 1990 to	
support transportation project in LA County	
San Gabriel and Lower Los Angeles Rivers and Mountains Conservancy	\$993,790
Prop 68- Statewide Development & Community Revitalization Grant	\$2,552,998
Prop 68- Statewide Park Development and Community Revitalization Grant	\$3,285,000
(Round 4)	

Barnes Park Multi-Benefit Stormwater Capture Project



Conceptual





Barnes Park Multi-Benefit Stormwater Capture Project

Construction Cost Estimate	\$17,250,000 to \$20,000,000	
Funding	Description	Fund Amount
Safe Clean Water	Measure W funds awarded thru	\$14,735,690
Program Grant	WASC and Administered Thru LACFDC	
Prop 68 -Statewide	State of California Parks and	\$3,090,000
Park Development	Recreation Department	
and Community		
Revitalization		
Available Funds:	Local Funds will be leveraged	\$3,000,000
Measure W and	should bids be higher than	
Quimby Fees	Construction estimate	
		\$20,825,690



Susan Rubio Zocalo Park



Susan Rubio Zocalo Park

Funding	Fund Amount
State of California 2021-22 Budget Act	\$6,000,000
Measure W	\$1,000,000
SB1	\$1,100,000
American Rescue Plan Act	\$1,200,000
Future Development Fund	\$1,500,000
	\$10,800,000



Roadside Park





Roadside Park

Funding	Fund Amount
U.S. Department of Housing and Urban Development (HUD) - Community	\$2,222,000
Project Funding	
	\$2,222,000



Morgan Park Outdoor Restroom Improvements

Funding	Fund Amount
American Rescue Plan Act	\$235,000
Available Funds: Quimby and LA County Regional Park & Open Space District	\$250,000

PROJECT COST ESTIMATES



Study Area:

Study Area ID

54

City of Baldwin Park

Prioritized Projects


Project Number	Project Description		Cost
1-3	Build New Park		\$16,651,159
	New Park Tasks: Land Acquisition Infrastructure/General Multipurpose Field- Grass Picnic Shelters	\$7,393,159 \$5,280,000 \$3,728,000 \$250,000	
4	Add Dog Parks at Barnes Park or Walnut Creek Park		\$695,200
5	Build New Pocket Park in the General Vicinity of Downtown		\$739,316
	New Park Tasks: Land Acquisition	\$739,316	
6	Add Infrastructure/General at TBD Location Downtown		\$780,000
7-9	Build New Park in the General Vicinity of Ramona Boulevard area near 605 Freeway		\$14,786,317
	New Park Tasks: Land Acquisition	\$14,786,317	
7-9	Add Infrastructure/General at Ramona Boulevard area near 605 Freeway		\$10,280,000
7-9	Add Multipurpose Field- Grass at Ramona Boulevard area near 605 Freeway		\$932,000
7-9	Add Playgrounds at Ramona Boulevard area near 605 Freeway		\$500,000
10	Repair Restrooms at All Parks in Study Area		\$168,000
	Study Area Total Costs		
	TOTAL COST FOR PRIORITIZED PROJECTS		\$45,531,992
	TOTAL DEFERRED MAINTENANCE*		\$8,697,391
	Replace amenities in "poor" condition	\$1,864,000	
	Repair amenities in "fair" condition	\$6,833,391	
	GRAND TOTAL		\$54,229,383

Lessons Learned/Challenges

TEAM

- Capacity
- Vision
- Internal Relationships
- External Partnerships/Relationships
- Opportunities/Persistent

Questions



City of Baldwin Park

Manuel Carrillo Jr.

Director of Recreation & Community Services

P: 626-813-5269

Email: mcarrillo@baldwinpark.com







BECOME A MEMBER: cityparksalliance.org/join

Thanks for joining us!

LA COUNTY'S PARK NEEDS ASSESSMENT: A CASE STUDY ON PARK EQUITY COLLABORATION

MODERATOR



Grace Cotangco Program Manager Prevention Institute grace@preventioninstitute.org



Norma García-González Director Los Angeles County Dept. of Parks and Recreation negarcia@parks.lacounty.gov

Francisco Romero Program Manager Prevention Institute Formerly with Promesa Boyle Heights francisco@preventioninstitute.org



Manuel Carrillo Jr. Director Recreation and Community Services City of Baldwin Park, CA MCarrillo@baldwinpark.com

ACCREDITATION AVAILABLE FOR:



Landscape Architecture Continuing Education System *NEW!* General CEUs



Greater & Greener June 21 - 25, 2024 Seattle, WA www.greatergreener.org

